

Welcome to the SEMS Management Group

Annual Meeting

23 September 2021



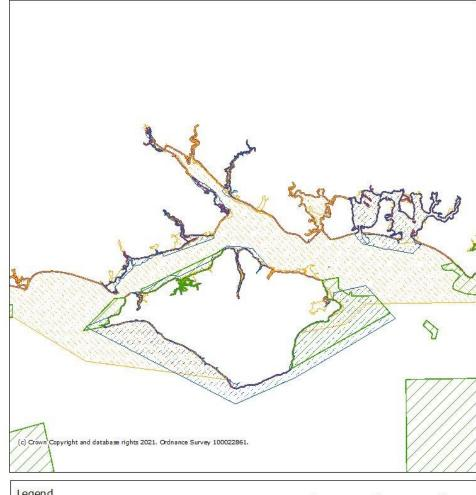
SEMS Staff


- Jason Scott Chair, SEMS Management Group
- Kate Ansell SEMS Officer
- Karen McHugh Natural Environment Group (NEG) Officer
- Jess Taylor Natural England lead

MAGIC

Solent Marine Sites

Map available in section 7.1 of the SEMS AMR







Annual Management Scheme Timeline

March/April

Online annual Survey completed by SEMS Management Group (MG). Annual Survey Report published (ASR)

May/June

Draft Annual Management Report (AMR) prepared and discussed by officers and chairs of SEMS/NEG

August

Draft AMR circulated to MG and stakeholder group

September

Annual MG meeting agrees the AMR and its actions

Spring/Autumn

NEG meets to discuss and progress strategic actions



SEMS MG Actions 2020 Update

- Action: Rename SEMS to 'Solent Marine Sites' Completed and logo revised.
- Action: Raise awareness that the Solent and Dorset Coast SPA is designated. Reminder that Eastern/Western waters of the Solent now designated.

Designation now included in the SEMS MS process.

 Action: Evaluate the impact of Covid-19 restrictions on SEMS Activities

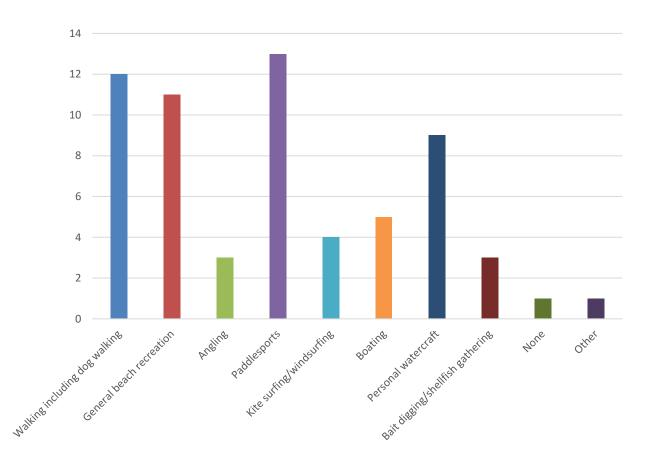
Survey completed Jan 2021 and published in spring 2021.

Covid-19 Restrictions



Snapshot survey of summer 2020 was conducted and published in Spring 2021 on activity levels, impacts and management measures. Uncertainty around restrictions has led to a second 'staycationer summer' for 2021.

Which recreational activities do you think saw a significant increase above normal summer levels?



RA Activity Duty and Responsibility Table



New for 2021, purpose is to help guide relevant authorities in the activities for which they may have a duty or responsibility when completing SEMS Survey.

SEMS Activity Duty/Responsibility Guide Jul-21 HA D Council EΑ Port A NE Activity 1. Accidental vessel discharges/emissions including oil spill and clean-up 2. Boat repair and maintenance 3. Fishing (including shellfisheries) 4. Fishing (shore based activities) 5. General Beach Recreation 6. Grazing and foraging (intertidal) 7. Land recreation – Dog walking 8. Land recreation – Walking (other than dog walking) 9. Littering and removal of litter 10. Mooring and anchoring 11. Operation of coastal flood and erosion risk management schemes 12. Operation of ports and harbours (maintenance of infrastructure) 13. Recreation – light aircraft * 14. Recreation – non-motorised watercraft 15. Recreation – powerboating or sailing with an engine 16. Slipway and jetty cleaning and maintenance 17. Wildfowling

Activity is duty/responsibility

Activity likely to be duty/responsibility in certain circumstances, e.g. as landowner, regulator, access control
Activity unlikely to be duty/responsibility



Annual Management Report 2021

Presentation of Key Findings

Kate Ansell



AMR Format

- Reviews seventeen non-licensable activities that take place around the Solent
- Survey asks about changes in activity levels and whether respondents think that an activity is impacting on the designated sites
- Annual Management report evaluates the survey findings and other relevant data collected by the SEMS Officer. Three sections for each activity:
- 1. Summary of the survey response
- 2. Evaluation and discussion incl. information on impacts and management measures. NE states if activity having detrimental impact on SEMS sites.
- 3. Actions
- Supplementary activity pages mirror the report on the SEMS website at: http://www.solentems.org.uk/sems/SEMS_Activities/



SEMS Draft Report Comments

- Another excellent and comprehensive report
- Well written, clear and concise report
- Member of stakeholder group queried why water quality not a key topic. Explained that SEMS looks at non-licensable activities, water quality from those activities will be looked at but not wider water quality issues, e.g. we support the Solent Water Quality and Boating workshops led by the EA/NE



SEMS Management Scheme Activities (Non-Licensable)

- 1. Accidental vessel discharges/emissions including oil spill and clean-up
- Boat repair and maintenance
- 3. Fishing (including shellfisheries)
- 4. Fishing (shore-based activities)
- 5. General beach recreation (change from land recreation other)
- 6. Grazing and foraging
- 7. Land recreation Dog walking
- 8. Land recreation Walking (other than dog walking)
- 9. Littering and removal of litter
- 10. Mooring and anchoring
- 11. Operation of coastal flood and erosion risk management schemes
- 12. Operation of ports and harbours (maintenance of infrastructure)
- 13. Recreation light aircraft
- 14. Recreation non-motorised watercraft
- 15. Recreation powerboating or sailing with an engine
- 16. Slipway and jetty cleaning and maintenance
- 17. Wildfowling



Key Findings of Annual Survey 2021

1. All 31 Relevant Authorities responded to the Annual Survey.



- Increases in activity recorded for walking (incl.dog walking), grazing and foraging, general beach recreation, non-motorised watercraft and motorised watercraft (table 2 in AMR).
- No change was mode value for all other activities (table 2 in AMR).
- 4. Activities highlighted by multiple respondents potentially *impacting* on SEMS sites included: **coastal walking (incl walking with dogs)**, **litter and the use of non-motorised recreational watercraft (esp. paddleboards)**.



SEMS MG Generic Actions

- 1. SEMS MG members should use the AMR and the activity pages on the SEMS website as a reference resource to help shape relevant plans and policies or management measures. See: http://www.solentems.org.uk/sems/SEMS Activities/.
- 2. SEMS MG members to feed information to the SEMS office throughout the year (sems@hants.gov.uk).
- 3. SEMS MG members to use the duty and responsibility table to guide what activity sections they need to complete in the SEMS Annual Survey.
- 4. SEMS MG to be aware that the spread of invasive non-native species can occur from any watercraft movement; this may be exacerbated as climate change allows species to extend beyond their current range. Please report any concerns in your SEMS Survey return.
- 5. Please view Section 5 of the Annual Survey Report for information on how plans and projects relate to activities and designated sites.
- NEG is exploring the use of mapping to identify bird sensitive hotspot areas at risk from non licensable activities. The Impacts of Paddlesports project is a pilot for this approach.

Section 6.0 in the AMR report provides a summary of all actions.



Marine Conservation Zones

Designated MCZs included in the Survey from 2020:

- The Needles
- Yarmouth to Cowes
- Bembridge
- The MMO's marine non-licensable activity (NLA) management approach is being developed. Studland Bay Marine Conservation Zone is the first site to be assessed by the MMO for NLA impacts. To support development of the approach, the MMO have an evidence project underway which is collating data on a number of MPAs. (MMO1136)
- Southern IFCA is in the process of completing its assessments of fishing activities within Yarmouth to Cowes and Bembridge MCZs.
- Following designation, Natural England started a baseline monitoring programme across all Marine Protected Areas. The inshore benthic marine survey of The Needles MCZ has been completed.



Next Steps

- 1. Approve the content of the Annual Management Report 2021
- 2. Discuss and agree/prioritise actions section 6.0 of the AMR 2021
- 3. Suggestions for future improvements in process or format

- 4. Please inform SEMS Officer of changes to staff and who should be on the SEMS mailing list
- 5. Make suggestions as to additional people to be included on the strategic stakeholder group (list at: http://solentems.org.uk/sems/ssg/)
- 6. Feed relevant evidence and reports to the SEMS Officer throughout the year and keep on file material for the Annual Survey



Date of Next Meeting

21 September 2022

Southampton or MS Teams



Boat repair and maintenance

Action (ongoing): Promote and share material on invasive non-native species

(INNS) relevant to SEMS features.

Lead/Partners: NEG and Natural England

Action progress: Material on this topic has been and will continue to be added to the SEMS website:

http://www.solentems.org.uk/sems/SEMS_Activities/Boat_repair/. The RAPID Life Project is now complete and is available at:

http://www.nonnativespecies.org/index.cfm?sectionid=58.

Actions closed for NEG.



Fishing (shore-based activities)

Action (2020 and ongoing): Progress the Solent Mudflat Strategy

Lead/Partners: NEG

- NEG Working Group agreed strategy website http://www.solentems.org.uk/natural_environment_group/NEGProjects/S MDG/.
- University of Portsmouth TEMITH provided part of the picture.
- Solent Forum Google MyMaps data shows metadata for the area.
- NE funding for UoP to build on the TEMITH data to map bait collection / hand gathering using Chichester Harbour as a case study. Now awaiting Sussex IFCA response to report to plan next steps.
- Hope to present this at November NEG.
- A list of hotspot areas will be generated using MyMaps dataset and evaluating data with Natural England/IFCA to understand hotspots and if any areas coincide with areas where bird populations may be particularly threatened by limited food supply/disturbance.



Land recreation - Dog walking and Walking

Action (2016 and ongoing): 5 year monitoring of the effectiveness of the SRMP not expected to be available until 2022.

Lead and partners: NEG

Action Progress: NEG will keep track of Solent Recreation Mitigation Partnership (SRMP) monitoring and continue with their liaising and support.

Future Action: Post 2022, evaluate whether the SRMP has achieved its objectives and assess whether it has mitigated bird disturbance impacts arising prior to 2010.



Littering and removal of litter

Action (2016 and ongoing): NEG to continue to develop the Cleans Solent Shores and Seas (CSSS) resource hub.

http://www.solentforum.org/services/Member Services/css/.

Lead/partners: NEG (development) and SEMS MG (to use)

- The Solent Forum working in partnership with EA to deliver a Solent Plastics Pollution Hub.
 - <u>www.solentforum.org/services/Member Services/Solent Plastics Pollution Hub/</u>. This will compliment CSSS and provide a legacy for the EA's PPP Project.
- CSSS has completed chapters on litter, microplastics, nutrients and boating. More chapters will be populated soon, the next will be amenity/public health.



Mooring and anchoring

Action (2020 and ongoing): All to support, promote and share information from the LIFE ReMEDIES project. See:

https://www.gov.uk/government/publications/life-recreation-remedies-project.

Lead and partners: SEMS Management Group and NEG

Two types of environmentally friendly moorings known as Advanced Mooring Systems have been installed near Yarmouth Harbour and are being monitored for their effectiveness. The Solent Forum will begin to collate this information under its habitat restoration pages -

http://www.solentforum.org/services/Member_Services/Habitat_Restoration/Solent_Seagrass_Restoration/.



Recreation - light aircraft

Winter Activity

Action (2019 and ongoing): NEG requests data annually from Bird Aware Solent on winter drone use and monitors trends. In 2019/20 the data shows low numbers of drone sightings and no sightings of drones causing disturbance. In 2020/21 the data was affected by Coronavirus so fewer surveys were taken. It showed a similar picture of low sightings.

Partners/lead: NEG and Bird Aware Solent

Summer Activity

Action (2020/21): NEG discussed, at its April 2021 meeting, the potential mechanisms for recording drone use in the summer months. NEG concluded that drone summer usage was not considered important in this context, as negative impacts of drones on bird health is generally only an issue in the winter.

Partners/lead: NEG Complete for NEG.



Recreation - non-motorised watercraft

Action (2020 and ongoing): NEG to ask Bird Aware Solent to report back on their work on educating recreational watercraft users once information is available.

Lead and partners: NEG and Bird Aware Solent.

Action progress: Ongoing.

Action (2020 and ongoing): NEG to research the evidence base for potential impacts from increased use of paddle boarding.

Lead and partners: NEG.

Action progress: New for 2020/21.

- New Project called IMP Solent To develop evidence base on the impacts of paddlesports on the Solent's designated habitats and species, in particular birds, and explore suitable management options, using Chichester Harbour as a case study.
- Website provides detail on two meetings held and project brief. Key piece of work is to develop a methodology in Chichester harbour to understand incidence and effects of Paddlesports. Surveys should begin in Autumn 2021. Results expected after two seasons.



Questions?

Designated Species and Habitats



Solent Maritime SAC (11,243.12 ha)

- Sandbanks which are slightly covered by sea water all the time
- Estuaries
- Mudflats and sandflats not covered by seawater at low tide
- Coastal lagoons
- Annual vegetation of drift lines
- Perennial vegetation of stony banks
- Salicornia and other annuals colonising mud and sand
- Spartina swards
- Atlantic salt meadows
- Shifting dunes along the shoreline with Ammophila arenaria ('White dunes')
- Desmoulin's whorl snail

Chichester and Langstone Harbours SPA (5,810.95 ha)

Bar-tailed godwit, common tern, curlew, dark-bellied Brent goose, dunlin, grey plover, little tern, pintail, red-breasted merganser, redshank, ringed plover, sanderling, sandwich tern, shelduck, shoveler, teal, turnstone, waterbird assemblage, wigeon